Application form for a Neighbourhood Forum Designation and Area Designation

Please complete this form with the information that Lambeth and Southwark Councils requires for an application for a neighbourhood area.

Name of Neighbourhood ForumHerne Hill Forum.....

Chair of Herne Hill Forum (Acting Chair).....

Contact details for Herne Hill Forum ... The Secretary,

A Statement regarding designation of the neighbourhood Forum (The neighbourhood Planning (General) Regulations 2012, Part 3 Regulation 8)

The Herne Hill Forum (the applicant) meets the conditions set out in 61F(5) of the 1990 Town and Planning Act as follows: *References in brackets refer to the relevant sections of the Herne Hill Forum Constitution (see Appendix 2)*

(1) It was established for the express purpose of furthering the social, economic and environmental well-being of the Herne Hill Area (Section 2.1)

(2) membership of The Forum is open to (Section 3.1)

- (i) individuals who live in the Herne Hill neighbourhood area,
- (ii) individuals who work in the Herne Hill neighbourhood area (whether for businesses carried on there or otherwise), and

(iii) individuals who are elected members of Lambeth or Southwark Borough councils which cover the Herne Hill neighbourhood area. (3) The Forum has at least 21 individual members each of whom - (i) lives in the neighbourhood area concerned, or (ii) works there (whether for

a business carried on there or otherwise) – at time of writing there are 19 (nineteen) members who live in the area concerned and 2 (two) who work there (as detailed in Appendix 4, page 4)

(4) it has a written constitution – see Appendix 2

	Question	Neighbourhood Forum Response	Council officer comment
1	How have you considered different routes to achieving your ambitions for your neighbourhood?	The Forum produced a vision for the area 4 years ago but it did not adequately address the aims of the 2011 Localism Act. We have successfully applied for funding and worked with the local authority on issues such as s106 funding to secure local improvements but the NP route will be more helpful in guiding future development of the area	
2	What are the opportunities and benefits of producing a Neighbourhood Plan for your area?	It will enable us to identify small sites which might be suitable for development, promote green issues, local employment, traffic management and local design. It will help us strengthen local engagement in the planning process and improve community links across two boroughs.	
3	Is there already a Neighbourhood Plan for this area?	NO	
4	How does this plan relate to boundaries of other neighbourhood areas? How does your proposal relate and effect other existing Neighbourhood Forums in the surrounding area? Does it support or conflict with their policies? If so how?	The only designated Neighbourhood Forum/Area around the area currently of Herne Hill is 'Tulse Hill', which is solely within the Borough of Lambeth. We have reached out to those Forums that exist and are active even if they are not designated Forums. We have had discussions with groups and forums representing Norwood, Brixton, Tulse Hill, Dulwich, SE5 (Camberwell), Loughborough Junction, other discrete areas and with groups representing Brockwell Park, with Lambeth and Southwark officers and members and also with a wide range of	

		residents' groups in the area. The plan and our proposed boundaries therefore relate closely to	
		some adjacent NP areas, and have been proposed	
		as a direct result of extensive consultation over the	
		past year. Areas within and to the north and east of	
		our proposed area are not currently proposing	
		neighbourhood plans but have been involved in	
		discussions about boundaries, some inconclusive.	
		No Neighbouring Forums have yet to bring forward a	
		Plan and therefore policies for consideration.	
5	What is the neighbourhood	The proposed boundary is shown on map ref	
	area to which the	appendix 1. Starting at the most north easterly point,	
	Neighbourhood Plan will	the junction of Denmark Hill and Champion Park, the	
	relate? Map and text please.	boundary, going clockwise, goes up Denmark Hill	
		and then turns south east along Sunray Avenue to	
		include the Sunray Gardens estate, (the	
		conservation area) . It includes Bessemer Grange	
		school, Charter school and goes along the back of	
		properties in Red Post Hill to N Dulwich station. The	
		boundary then goes s-w along the railway, and	
		includes the site of the velodrome. The boundary	
		then goes south west along Giant Arches Road, until	
		the back of houses with Croxted Road, south to the	
		junction with Turney Road, south and southwest	
		again to include houses in Turney Road opposite Rosendale school. From there across Rosendale	
		Road to include the Lairdale estate, north west along the railway to turn south west to include the	
		former milk depot at 279 Rosendale Road. It then	
		turns south west along Norwood Road to no 249.	
		$\frac{1}{1000}$	

		Then west to include both sides of Trinity Rise and Brockwell Park Gardens. Then north east all the way along the park boundary to include the first houses in Brixton Water Lane up to the park entrance. Then	
		along a short length of Dalberg Road and down the middle of Barnwell Road to Railton Road, crossing there to include Mayall Road by going along the railway s-e to Shakespeare Road to include the	
		depot site, where the boundary turns north along the railway, turning east before Loughborough Junction and not including the railway arches+forecourts, along the railway back to the junction with Denmark	
6	What are the alternative	Hill. We developed the boundary through an iterative	
-	boundaries that you have	process of local surveys on the ground and via a	
	considered and why did you	web survey of where people felt they lived, as well	
	chose the boundary proposed?	as through successive meetings and negotiations	
		with a range of local groups and community	
		organisations, council officers, and ward members.	
		Our original boundary included Brockwell Park which is designated Metropolitan Open Land and	
		other areas now felt to be part of Dulwich, and	
		Camberwell. We have adjusted our draft boundary	
		significantly as we have gone along to incorporate	
		many rounds of feedback, and have reached	
		compromises with neighbouring groups that go	
		some way towards meeting both their and our	
		priorities. We recognize that the northern boundary	
		includes a large part of the LJAG master plan area and we felt this is justified for two reasons. Firstly,	
		and we release is justified for two reasons. This ly,	

		we carried out additional survey work in the autumn of 2016 in those streets closest to Loughborough	
		Junction and the evidence supported residents	
		feeling a sense of 'belonging' in Herne Hill – this	
		survey was recognised by the Milkwood Road	
		Resident's Association which covers 4 streets within	
		the LJAG Master Plan. These results were shared	
		with LJAG but they have not been prepared to	
		reconsider their objection. Secondly, LJAG is not	
		proposing to prepare a neighbourhood plan: we	
		recognize the efforts that they, the Council and	
		appointed consultants have put into the master plan	
		process but a NP will have a statutory status	
		whereas the master plan is advisory. We have told	
		LJAG that the content of the masterplan where it	
		conforms with the objectives of the HH NP can be	
		included within the NP and we feel this will be to the	
		longer term benefit of the area.	
		With regard to the boundary with Brixton the	
		boundary coincides with the ward boundary.	
		Contact from a representative of the Brixton Society	
		and Brixton Forum suggested that there is some overlap between Brixton with our boundary in the	
		Barnwell/Railton/Mayall Roads area but we have	
		received no formal response requesting a proposal	
		from Brixton. We feel that because of the ward	
		boundary and engagement activity with these	
		streets by the Forum historically a preference for	
		inclusion in Herne Hill can be justified.	
7	What are the physical	We started by looking at the SE24 area and ward	

	characteristics, planning and	boundaries but as these did not seem to accurately	
	any other reasons that you	represent the perception of where it was felt Herne	
	considered for choosing the	Hill was, we decided to carry out as extensive a	
	boundary?	consultation exercise with local residents and	
		businesses as resources allowed. Some boundaries	
		fall naturally along roads and railway lines which act	
		as a barrier to communities. Elsewhere the	
		boundary has developed following discussions with	
		neighbouring forums and other groups. We have	
		taken care to ensure boundaries do not separate	
		properties from their gardens and go down the	
		middle of roads where appropriate and that the	
		characteristics of the residential buildings are of a	
		consistent scale and style.	
		The area encompasses more than 16,000	
		residential addresses (census 2011) and over 200	
		businesses, mainly in the centre of Herne Hill and 2	
		industrial estates along Milkwood Rd.	
		The boundary surrounds the Town Centre of Herne	
		Hill as well as the Hill itself and therefore spans both	
		the London Borough of Southwark and Lambeth	
		whose boundary runs through the middle of both the	
		Town Centre and the Hill.	
8	Have you consulted a range of	To determine levels of interest and explore Area and	
	local people, partners,	therefore applicability of Forum definition we	
	businesses, community	developed a neutral survey throughout a year long	
	groups, residents, councillors	consultation exercise asking people which	
	and other stakeholders to	neighbourhood they felt they lived in and recorded	
	assess levels of interest? What	their postcode. This is per a recommended	
	did they say? Where did they	approach in the Locality "Neighbourhood Plans	

think the boundary should be? How did they relate to the proposed neighbourhood? How many did you consult? What were the demographics?	Roadmap Guide". This has provided us with a wealth of data which we have used in our discussion with local groups to further refine our proposals. We set up a neighbourhood plan mapping page on the Herne Hill Forum website and publicised this through the Herne Hill e-newsletter which is sent to 6,700 people. This had been supplemented by face to face survey work with wide ranging discussions with many local residents and tenants groups, and with individuals using street corner surveys, web surveys, and web discussion forums, successive newsletter posts, including 200 local businesses, and regular liaison and discussion with all of our local councillors. In total, we have received 620 responses to our question 'which neighbourhood do you feel you live in', via many different channels. Over 50% of respondents expressed an interest in being involved in future process when asked. By using a mix of different approaches, ranging from standing in the Sunday market, to surveying people coming out of schools, to walking the local shopping district with a clip board, we managed to capture responses from a wide demographic range, and to engage with people who were not previously known to the Forum. We uploaded each of these survey responses to our	
	interactive map as a 'pin' – which we set to show whether people did or did not feel that they lived in	

	 Herne Hill. We used this process to help develop our iterative map draft boundary, which we then took out and tested through successive meetings and more survey work. The resulting evidence is shown on map ref appendix 3. In addition to this work, we held a launch event for the Neighbourhood Plan consultation process on 27 January 2016, which was attended by 150 people. This enabled us to spend a full evening consulting on ideas, aspirations, and priorities for local planning, and to recruit a whole new task force of volunteers to take this work forward. 	
	All councillors from Thurlow Park Ward, Herne Hill Ward and Village Ward played an active role in Neighbourhood Planning meetings and the consultation on the formation of the plan process. In Herne Hill ward Councillor Dickson worked closely with groups of residents on the proposal as Councillor Deckers-Dowber did in Thurlow Park ward and Jane Lyons in Village Ward. Councillor Cowell worked with the Norwood and Tulse Hill Forums, coordinating issues between the different groups and all other Councillors helped in shaping the project.	
	The demographics of the proposed area are assessed in Appendix 4.	
9 How have you resolved conflic	t There were issues at first with the boundaries with	

with other groups who have issues with your proposal?	Norwood and Tulse Hill forums and with groups representing Loughborough Junction and Brockwell	
	Park, and we have met with Loughborough Junction Action Group, Milkwood Road Residents	
	Association, SE5 Forum, and Brockwell Park	
	Community Partners, Rise and Gardens Residents	
	Association, residents of the Lower Peabody estate,	
	and representatives of the Herne Hill velodrome, and other groups representing Ruskin Park and	
	roads in SE5 between Ruskin Park and Denmark	
	Hill (FoRP and RoTHRA). As far as Southwark is	
	concerned, we have discussed boundary issues with	
	the Dulwich Society and other groups in the Dulwich	
	area and taken advice from officers about inclusion of the Champion Hill estate and believe the	
	proposed boundary is now robust on the basis of	
	gathered evidence. Burbage and Turney Rd. RA	
	carried out additional survey work (Apr. 17) which	
	we have accepted as justification for not including a	
	section of Burbage Rd. in the Plan. With the	
	agreement of LJAG, SE5 Forum, FoRP, Milkwood Rd. RA and Ruskin on the Hill RA (RoTHRA) we	
	conducted additional survey work north of Lowden	
	Rd. and NE of Herne Hill Rd. inclusive. This	
	evidence indicates an overlap between what is	
	thought of as Herne Hill and Loughborough	
	Junction. This additional survey work also indicated	
	strong support for green space and supports our proposal to include Ruskin Park within the Plan,	
	noting that the Camberwell Forum do not currently	

plan to develop a Neighbourhood Plan. We recognise that LJAG do not agree with our proposed boundary but as explained above we feel it can be justified. Wherever a conflict has arisen, we have endeavoured to meet in person to agree the best way forward together and arrived at a compromise that represents the best solution for both parties. This has been supported and guided by planning officers from both Councils, as well as by local councillors. With regard to specific sites or areas which might still be an issue with our neighbours, we feel the Velodrome should be included in Herne Hill, not just because of its name and its iconic status as a Herne Hill asset but also because its inclusion will fit in well with what we expect to be one of the key aims of our plan, namely to encourage cycling and community engagement. The velodrome trust has indicated that they wish to be in the Herne Hill NP area	
We are aware of the current proposals for a masterplan for the LJAG area but as it is not certain if there will be a Neighbourhood Plan in the future for those areas we have included in our proposed boundary those streets which from our survey work seem to feel they are in Herne Hill. We can commit to accepting the final results of the masterplan for Loughborough Junction as far as they affect areas within whatever the final boundary there is agreed, subject to such proposals according with the overall	

		aims of the Herne Hill neighbourhood plan.	
10	What did your review of existing local policy to identify how well it covers community concerns and aspirations find?	There seemed to be insufficient local detail about issues such as traffic, local design and green issues, and no identification of small opportunity sites. A few small sites have since been included in the consultation version of the New Southwark Plan but the detail is limited.	
11	What are the resource implications (time and money) of producing a Neighbourhood Plan? How will you provide them?	 Following an EGM held on January 27th 2016 to agree changes to the constitution, we received many offers of assistance and have since set up 3 working groups to look at particular aspects of the process as well as a regular group to look at submission progress and wide matters. All of this resource is being offered on a volunteer basis and so is resource neutral. We are confident that the majority of the work going forwards will be undertaken with volunteer resource as our main asset, and this is based on the high levels of community engagement and volunteering that define the Herne Hill community. There is a wide range of technical and professional expertise from those now involved as volunteers. To oversee this work and ensure continuity of delivery to date, we have contracted in project management support. Thus far, we have received a grant of £5,850 from Locality. This has been 	

		invested in project management over the past 12 months In addition to this, we have received support in kind from Aecom, via the DCLG programme. We are now at the end of these resources, and will be applying for the next phase of available funding and support to sustain this over-arching resource platform.	
12	Who are the 21 members of your neighbourhood forum? Do you have a resident, business and ward member on the forum? How is this group representative of the demographics of the proposed area?	 The list of our 21 members is attached as Appendix 4. The Committee is drawn from different places in the Herne Hill neighbourhood area (the "Area") and from different sections of the community in the Area. The Committee members: Geographically live throughout the Area across both the Lambeth and Southwark side Range from long standing residents of 40 years and more, some with families who have been here much longer, to those who have arrived very recently. Include long standing community activists with over 20 years track record and well connected as a result through to those who are new to community engagement locally and bring fresh and different perspectives as well as new connections and networks 	

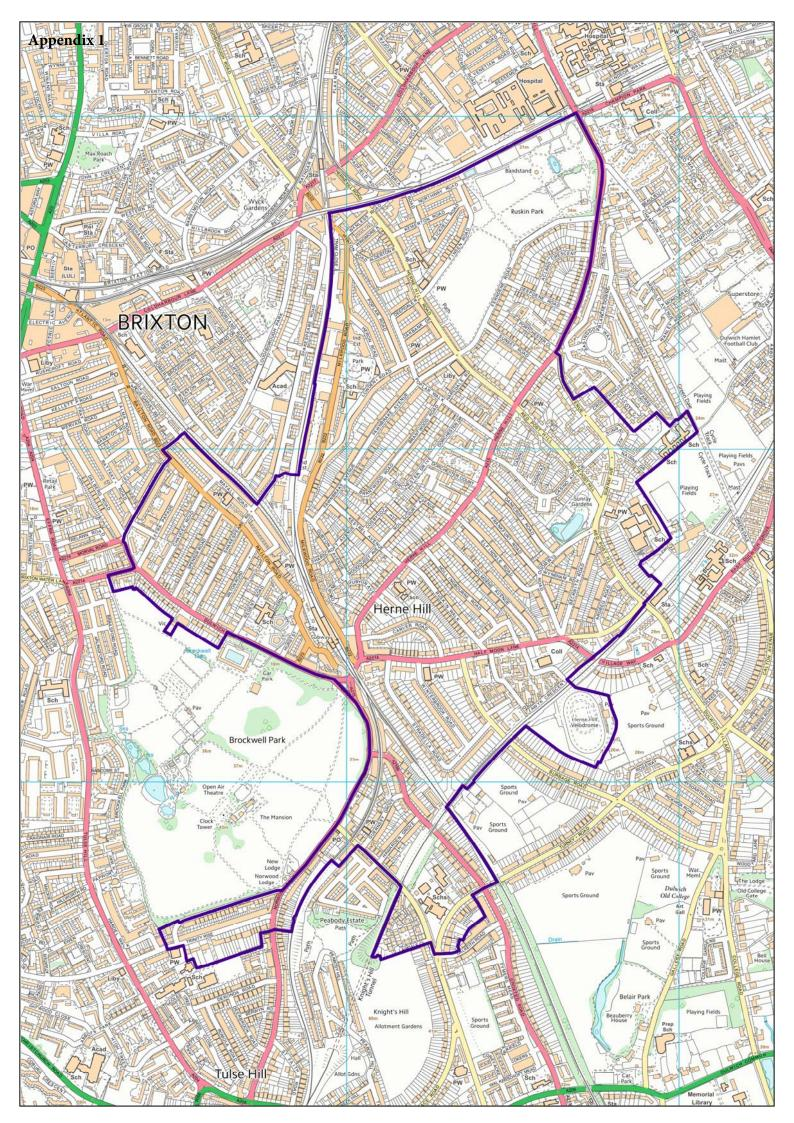
 Bring experience and ideas to the Herne H Forum and neighbourhood from all over th UK and abroad. Are actively involved in a very large numb of community, neighbourhood and resider groups through their work specialities, livin location, interests, experience, families, children, friends and their beliefs. For instance, we have been working closely w residents of local estates on a variety of community initiatives, and these existing relationships have enabled residents to fe their views into our initial consultation pro- for the plan Include local business owners and have active engagement with local businesses both large and small through several work groups and communication tools facilitate the Forum Actively engage with younger people as parents but also through HH Forum activit working with primary level (for example ou market square greening project) and secondary level students (for example ou market square greening project) and secondary level students (for example sixi formers undertook some of the survey and initial consultation work for the proposed plan). 	ne her ht ng hit heed cess sting d by ties ur th d
--	--

we have a core group of associates and regular	
volunteers who strengthen our local links.	
We amended the Constitution to make it possible for	
Councillors to become members of the Forum in	
Jan. 2016. There have been 2 Committee elections	
to which all Councillors were invited since then.	
Although no Councillors have joined the Forum at	
least one Councillor from each of the three ward	
areas within the proposed plan area regularly attend	
our plan meetings (as membership of the	
Neighbourhood Planning Working Group) and are	
integral to our neighbourhood planning work. See	
further statement about Councillors in section 8	
above.	
We believe we have made reasonable attempts to	
secure membership of the Forum this way, and	
when asked, all Councillors across the 3 wards (with	
the exception of Cllr Kirby, Southwark and Cllr	
Holborn, Lambeth who did not respond) responded	
in agreement to the following statement:	
"Herne Hill Forum established a sub-committee	
entitled the Neighbourhood Planning Working Group	
on the basis that its sole function was to develop the	
Neighbourhood Plan for Herne Hill. Councillors from	
each of the three wards which make up the Herne	
Hill area were invited to join and individuals from	
within these three wards regularly participated and	
contributed to this Group. (Full records of	
 attendance of councillors at these meetings can be	

made available through minutes of the Group). Our understanding as councillors was that this was a suitable and satisfactory level of engagement for the Neighbourhood Plan and therefore becoming a member of the Herne Hill Forum for the purpose of Neighbourhood Planning was not necessary at this time."	
 From a census profile perspective the table in Appendix 4 shows the diversity of our committee and how in many respects the committee group mirrors the profile of the neighbourhood, be this in terms of: Gender - a female 43% and male 57% split Ethnicity - a mix of White (85%) and Black African/Caribbean/Black British (15%) Age - ranging from 30 through to 76 Country of birth - with most (62%) but not all born in the UK Household types - most (76%) live in households with children; live in their own home (60%) and have English as their main household language (90%) Health – 50% say their health is good with 35% saying health issues impact on their day to day activities. Economically – most Committee members are either employed, self-employed or retired. 	

10		The Fewers is enough a provide the Area and has	
13	How does your neighbourhood	The Forum is open to any one in the Area and has	
	forum reflect the needs of the	been active in and around the Area for over 15	
	people in the local area	years. The diversity of membership (see above	
	ensuring equal opportunities	statement) and their links into a wide range of	
	for all	community groups and organisations across the	
		Area facilitates engagement with and recognition of	
		community needs on an on-going basis.	
		We are developing a communications platform	
		pursuant to both non-digital and digital	
		communications as this reflects the communication	
		demographic of the Area. This includes a central	
		market stall to facilitate community participation in	
		the Neighbourhood Plan – this facility is open to all	
		community groups to use for their individual	
		engagement purposes as much as those of the	
		Forum.	
14	Please enclose your	This is attached as Appendix 2.	
	constitution. We would		
	recommend that this should		
	meet the standards set out by		
	the charity commission. This is		
	required for us to make a		
	decision on whether the group		
	could operate as a		
	Neighbourhood Forum.		

NB This application form is based on the DCLG Good practice guidance prepared by Locality <u>http://locality.org.uk/wp-content/uploads/Roadmap-worksheets.pdf</u>



CONSTITUTION OF THE HERNE HILL FORUM

(As agreed at an Extraordinary General Meeting (EGM) held on January 27th 2016.

1. NAME

The name of the organisation shall be **THE HERNE HILL FORUM**.

2. PURPOSE

2.1 The Herne Hill Forum has been created for the express purpose of furthering the social economic and environmental well being of Herne Hill, to include individuals living or wanting to live in the area, together with registered businesses and other organisations in an area defined but not limited to the Herne Hill neighbourhood.

2.2 The Forum aims to give a voice to the residents and businesses of Herne Hill and to reflect their aspirations and concerns, to promote Herne Hill and, in collaboration with the Boroughs of Lambeth and Southwark and with other relevant organisations and individuals, to work to sustain and improve the area's economy and environment and the quality of life and amenity of its residents, businesses and visitors.

- 2.3 The Forum will seek to achieve this purpose by
 - Actively encouraging all members to participate in the activities of the Forum
 - Providing a forum for discussion of issues that may affect the area and for generating ideas and proposals to enhance the area
 - Preparing a Neighbourhood Plan which will set out the policies of the Forum and any development sites for the area taking into account the need to balance the different concerns of those who live and work in the area, the planning context and the support resources available
 - Improving and supporting cross boundary planning and processes in the area
 - Supporting and developing projects and other activities that are of benefit to the area
 - Proposing priorities for the Community Infrastructure Levy Pot spend and agreeing this with the lead council
 - Encouraging monitoring and contributing to the implementation of the neighbourhood plan.

3. MEMBERSHIP

3.1 Membership of the Herne Hill Forum shall be open to any individual who lives works or carries out business in Herne Hill and to any local representative group, organisation and business with an interest in Herne Hill, including ward councillors representing any part of the area and with a commitment to furthering the Forum's objectives.

3.2 The Forum will encourage as wide a representation of the local community as possible to represent as far as is realistic the range of voluntary groups and business in the area. It will actively seek individual membership to represent the social and ethnic makeup of the area.

3.3 Only those person or groups who have previously indicated their willingness to be included on the Forum's email list and thereby having registered their details with the Forum will be entitled to vote at an AGM or EGM.

4. MEETINGS

1. Forum AGMs, EGMs and public meetings shall be open to anyone to attend.

An Annual General Meeting (AGM) shall be held in or about March of each year to receive the Forum Committee's report and accounts and to elect Officers.
 The committee shall decide when other public meetings of the forum shall be held but the general aim is to hold at least 3 public meetings each year in addition

to the AGM and any EGM.

4. A quorum for a meeting of the Forum where a vote is taken shall be 20 members.

5 The Committee shall publicise the date of the AGM and all general Forum meetings at least fourteen days before each meeting.

6. Where a motion is to be put to a meeting of the Forum, copies of that motion shall be notified to members at least 14 days before that meeting

5. OFFICERS

- 1. The Officers of the Forum shall be: Chair, Vice Chair, Secretary, and Treasurer.
- 2. Nominations for electing Officers, supported by a seconder and with the prior consent of the nominee, shall be made to the Secretary in writing (which includes by email) before the AGM.
- Nominees for election as Officers shall declare at the AGM at which their election is to be considered any financial or professional interest likely to be of concern to the Forum and its members
- 4. Officers shall relinquish their office every year and shall be eligible for re-election at the AGM.

6. FORUM COMMITTEE

- 1. The Committee shall comprise the Officers of the Forum, plus up to 20 additional members, who may be a combination of individual members and representatives of other local organisations, such organizations to be agreed by the Committee.
- 2. The Committee shall be responsible for managing and administering the Forum.
- 3. Nominations for additional members shall be made at each AGM. Each additional member shall stand down before the AGM, but may seek re-nomination.
- 4. The Committee may fill any vacancies occurring amongst its members during the year and additional members may be co-opted at any time.
- 5. The committee shall hold at least 8 meetings a year.
- 6. One third of the Committee's members shall constitute a quorum.
- 7. The Chair shall not have a vote, except that in the event of an equality of votes cast at a Committee meeting, the Chair shall have a casting vote.
- 8. Where it would help further its objectives, the Committee may seek the Forum's membership of other organisations and nominate individual members to represent the Forum in such organisations.

7. SUB-COMMITTEES

The Committee may set up sub-committees or other groups for specific purposes as deemed necessary. The Committee shall appoint a Chair and a Secretary of each sub-committee or group. All actions and proceedings of each sub-committee or group shall be reported to and be confirmed by the Committee as soon as possible. Officers, who shall have the right to attend ex-officio, shall be advised in advance of the dates, venues and agendas of all sub-committee meetings. Members of the Committee may be members of any sub-committee. Membership of a sub-committee shall be no bar to appointment to the

Committee. Sub-committees shall be subordinate to and may be regulated or dissolved by the Committee.

8. AREA OF INTEREST

The area of interest for the Forum is primarily the SE24 postal district but shall also include other adjacent areas considered to be part of Herne Hill but the area of interest shall not necessarily be restricted to these areas, For the purposes of any future neighbourhood plan, this boundary is shown on plan appendix 1. The forum reserves the right to review the boundary of its area of interest from time to time and suggest amendments.

9. DECLARATION OF INTEREST

Every member of the Committee or any sub-committee who is present and who has any direct or indirect financial or professional interest in any item discussed shall declare such interest. He/she shall not discuss any such item (except by invitation of the Chair) or vote thereon.

10. FUNDING AND EXPENDITURE

- 1. The Committee may raise funds and apply for and receive grants, subscriptions and donations; and open and operate bank accounts in the name of the Forum.
- 2. The Committee shall, out of the Forum's funds, pay all proper administrative and management expenses. After paying these expenses, the remaining funds shall be applied by the Committee to further the Forum's objectives.

11. AMENDMENTS

This Constitution may be altered by a resolution passed by not less than two thirds of the members present and voting at an AGM or EGM. The notice of any such meeting must include notice of the resolution, setting out the terms of the alteration proposed.

12. NOTICES

Any notice required under these rules shall be deemed to be given if left at or sent by prepaid post, by Email or by text message to the address of that member last notified to the Secretary.

13. WINDING UP

The Forum may be dissolved by a two thirds majority of members voting at an AGM or EGM. If a motion for the Forum's dissolution is to be proposed, specific reference shall be made to this motion when giving notice of the meeting. In the event of dissolution, the Forum's available funds shall be transferred to one or more organisations having similar objectives, to be chosen by the Committee. On dissolution the Forum's minute books and other records shall be deposited with Lambeth Archives.

Appendix 3

Herne Hill Neighbourhood Plan Technical Evidence supporting boundary

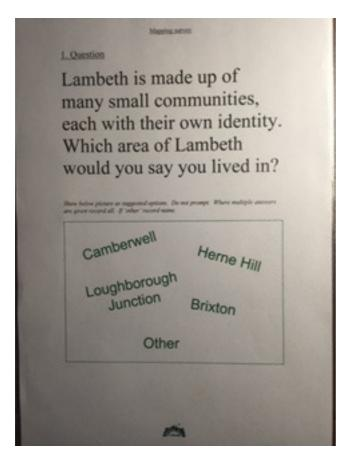
As part of evidence gathering for Neighbourhood Planning, surveys were conducted asking where people identify with (see Page 2). Postcode and neighbourhood(s) were recorded. A 'natural neighbourhood' boundary can be perceived from this plotted data on Page 3. The 'neighbourhood' encompasses a majority of survey responses by street that are associated with Herne Hill coupled with use of proximal boundaries which recognise the geography and character of the neighbourhood, such as railway lines, housing estates, roads and parks. [Communicated 23/1/2017 as part of preconsultation work].

In the northern area of the region additional surveying was conducted by door knocking, from Lowden Rd. NE towards Loughborough Junction and from Herne Hill Road both NW and SE of Ruskin Park. In this region an additional optional question (2) was posed during this specific process "What asset in your area is most important to you?" – 100 responses were received of which 49 were associated with green space, namely "park". N.B. the question was open and not leading as to views on any particular asset.

The following question process was followed during door knocking exercises:

1. Question

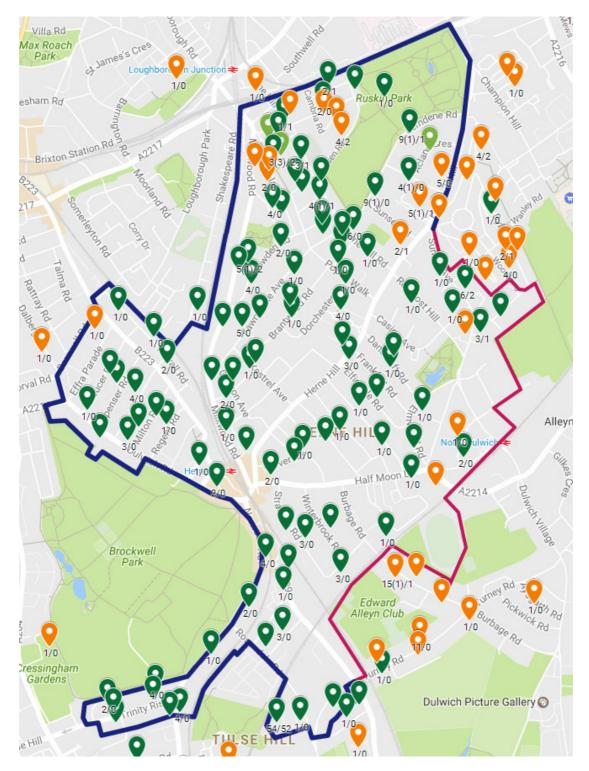
A laminated questionnaire was used to conduct the door-step survey.



This is an example used along the northern area of the boundary in Lambeth. Suggested names were tailored around the boundary, e.g. in the Southwark area Dulwich would feature alongside Herne Hill and 'other'.

2. Supplementary Question (if possible)

What asset in your area is most important to you? (do not prompt).



Evidence mapped by postcode inc. proposed boundary

Green pins denote postcodes where a majority of survey responses identified with Herne Hill, vs somewhere else; Orange pins denote postcodes where a majority of responses identified with somewhere other than Herne Hill.



Survey response information

Question 1

postCode	Responses	explanation
Ruskin Park	1/0	1 said Herne Hill
SE21 7AW	2/0	2 said they dont live in Herne Hill ; 0 said they live in Herne Hill
SE21 7JA	4/0	4 said they dont live in Herne Hill ; 0 said they live in Herne Hill
SE21 7JB	11/0	11 said they dont live in Herne Hill ; 0 said they live in Herne Hill
SE21 7JH	1/0	1 said they live in Herne Hill ; 0 said they dont live in Herne Hill
SE21 7JJ	5/0	5 said they dont live in Herne Hill ; 0 said they live in Herne Hill
SE21 7JL	1/0	1 said they dont live in Herne Hill ; 0 said they live in Herne Hill
SE21 7JR	1/0	1 said they dont live in Herne Hill ; 0 said they live in Herne Hill
SE21 7LL	1/0	1 said they dont live in Herne Hill ; 0 said they live in Herne Hill
SE21 8LE	1/0	1 said they dont live in Herne Hill ; 0 said they live in Herne Hill
SE21 8LJ	1/0	1 said they dont live in Herne Hill ; 0 said they live in Herne Hill
SE21 8LR	1/0	1 said they live in Herne Hill ; 0 said they dont live in Herne Hill
SE21 8LT	1/0	1 said they live in Herne Hill ; 0 said they dont live in Herne Hill
SE21 8LU	1/0	1 said they live in Herne Hill ; 0 said they dont live in Herne Hill
SE21 8NA	54/52	54 said they live in Herne Hill ; 52 said they dont live in Herne Hill
SE21 8NG	1/0	1 said they dont live in Herne Hill ; 0 said they live in Herne Hill
SE21 8NJ	1/0	1 said they dont live in Herne Hill ; 0 said they live in Herne Hill
SE21 8NL	1/0	1 said they live in Herne Hill ; 0 said they dont live in Herne Hill
SE22 8QD	1/0	1 said they dont live in Herne Hill ; 0 said they live in Herne Hill
SE22 8ST	1/0	1 said they live in Herne Hill ; 0 said they dont live in Herne Hill
SE22 9EP	1/0	1 said they dont live in Herne Hill ; 0 said they live in Herne Hill
SE24 0AA	9(1)/1	9 said they live in Herne Hill of who 1 said they also live somewhere else ; 1 said they dont live in Herne Hill
SE24 0AB	9(1)/0	9 said they live in Herne Hill of who 1 said they also live somewhere else ; 0 said they dont live in Herne Hill
SE24 0AD	6/0	6 said they live in Herne Hill ; 0 said they dont live in Herne Hill
SE24 0AE	1/0	1 said they live in Herne Hill ; 0 said they dont live in Herne Hill
SE24 0AF	5/0	5 said they live in Herne Hill ; 0 said they dont live in Herne Hill
SE24 0AG	1/0	1 said they live in Herne Hill ; 0 said they dont live in Herne Hill
SE24 0AH	4(1)/1	4 said they live in Herne Hill of who 1 said they also live somewhere else ; 1 said they dont live in Herne Hill

postCode	Responses	explanation
SE24 0AN	3/1	3 said they live in Herne Hill ; 1 said they dont live in Herne Hill
SE24 0AP	2/2	2 said they live in Herne Hill ; 2 said they dont live in Herne Hill
SE24 0AQ	1/0	1 said they live in Herne Hill ; 0 said they dont live in Herne Hill
SE24 0AR	1/1	1 said they live in Herne Hill ; 1 said they dont live in Herne Hill
SE24 0AU	1/0	1 said they dont live in Herne Hill ; 0 said they live in Herne Hill
SE24 0AW	4/0	4 said they live in Herne Hill ; 0 said they dont live in Herne Hill
SE24 0AX	3/0	3 said they dont live in Herne Hill ; 0 said they live in Herne Hill
SE24 0AY	3/1	3 said they live in Herne Hill ; 1 said they don't live in Herne Hill
SE24 0BA	1/0	1 said they live in Herne Hill ; 0 said they dont live in Herne Hill
SE24 0BE	5/0	5 said they live in Herne Hill ; 0 said they dont live in Herne Hill
SE24 0BH	4/0	4 said they live in Herne Hill ; 0 said they dont live in Herne Hill
SE24 0BJ	5(1)/2	5 said they live in Herne Hill of who 1 said they also live somewhere else ; 2 said they dont live in Herne Hill
SE24 0BL	2/0	2 said they dont live in Herne Hill; 0 said they live in Herne Hill
SE24 0BN	2/0	2 said they live in Herne Hill ; 0 said they dont live in Herne Hill
SE24 0BP	2(1)/1	2 said they dont live in Herne Hill of who 1 said they also live somewhere else ; 1 said they live in Herne Hill
SE24 0BQ	2/0	2 said they live in Herne Hill ; 0 said they dont live in Herne Hill
SE24 0BT	7/2	7 said they live in Herne Hill ; 2 said they dont live in Herne Hill
SE24 0BU	1/0	1 said they live in Herne Hill ; 0 said they dont live in Herne Hill
SE24 0BX	1/0	1 said they live in Herne Hill ; 0 said they dont live in Herne Hill
SE24 0BY	3/0	3 said they live in Herne Hill ; 0 said they dont live in Herne Hill
SE24 0BZ	1/0	1 said they live in Herne Hill ; 0 said they dont live in Herne Hill
SE24 0DH	1/0	1 said they live in Herne Hill ; 0 said they dont live in Herne Hill
SE24 0DJ	3/0	3 said they live in Herne Hill ; 0 said they dont live in Herne Hill
SE24 0DT	2/0	2 said they live in Herne Hill ; 0 said they dont live in Herne Hill
SE24 0DX	1/0	1 said they live in Herne Hill ; 0 said they dont live in Herne Hill
SE24 0EB	1/0	1 said they live in Herne Hill ; 0 said they dont live in Herne Hill
SE24 0ED	4/0	4 said they live in Herne Hill ; 0 said they dont live in Herne Hill
SE24 0EG	1/0	1 said they live in Herne Hill ; 0 said they dont live in Herne Hill
SE24 0EL	1/0	1 said they live in Herne Hill ; 0 said they dont live in Herne Hill
SE24 0GB	1/0	1 said they live in Herne Hill ; 0 said they dont live in Herne Hill
SE24 0HE	1/0	1 said they live in Herne Hill ; 0 said they dont live in Herne Hill
SE24 0HR	2(1)/0	2 said they live in Herne Hill of who 1 said they also live somewhere else ; 0 said they dont live in Herne Hill

postCode	Responses	explanation
SE24 0HS	1/0	1 said they live in Herne Hill ; 0 said they dont live in Herne Hill
SE24 0HT	3(3)/2	3 said they live in Herne Hill of who 3 said they also live somewhere else ; 2 said they dont live in Herne Hill
SE24 0HU	2/1	2 said they live in Herne Hill ; 1 said they dont live in Herne Hill
SE24 0HX	3/2	3 said they dont live in Herne Hill ; 2 said they live in Herne Hill
SE24 0HZ	4/0	4 said they live in Herne Hill ; 0 said they dont live in Herne Hill
SE24 0JB	11(1)/1	11 said they live in Herne Hill of who 1 said they also live somewhere else ; 1 said they dont live in Herne Hill
SE24 0JE	2/0	2 said they live in Herne Hill ; 0 said they dont live in Herne Hill
SE24 0LA	4/0	4 said they live in Herne Hill ; 0 said they dont live in Herne Hill
SE24 0LG	1/0	1 said they dont live in Herne Hill ; 0 said they live in Herne Hill
SE24 0NG	2/0	2 said they live in Herne Hill ; 0 said they dont live in Herne Hill
SE24 0NJ	3/0	3 said they live in Herne Hill ; 0 said they dont live in Herne Hill
SE24 0NL	2/0	2 said they live in Herne Hill ; 0 said they dont live in Herne Hill
SE24 0NP	2/0	2 said they live in Herne Hill ; 0 said they dont live in Herne Hill
SE24 0NS	2/0	2 said they live in Herne Hill ; 0 said they dont live in Herne Hill
SE24 0NT	1/0	1 said they live in Herne Hill ; 0 said they dont live in Herne Hill
SE24 0NU	2/0	2 said they live in Herne Hill ; 0 said they dont live in Herne Hill
SE24 0PA	2/0	2 said they live in Herne Hill ; 0 said they dont live in Herne Hill
SE24 0PH	2/0	2 said they live in Herne Hill ; 0 said they dont live in Herne Hill
SE24 0PJ	1/0	1 said they live in Herne Hill ; 0 said they dont live in Herne Hill
SE24 0PS	1/0	1 said they live in Herne Hill ; 0 said they dont live in Herne Hill
SE24 0QP	1/0	1 said they live in Herne Hill ; 0 said they dont live in Herne Hill
SE24 0SB	1/0	1 said they live in Herne Hill ; 0 said they dont live in Herne Hill
SE24 2PY	2/0	2 said they live in Herne Hill ; 0 said they dont live in Herne Hill
SE24 9AA	4/0	4 said they live in Herne Hill ; 0 said they dont live in Herne Hill
SE24 9AE	2/0	2 said they live in Herne Hill ; 0 said they dont live in Herne Hill
SE24 9AF	1/0	1 said they live in Herne Hill ; 0 said they dont live in Herne Hill
SE24 9AG	4/0	4 said they live in Herne Hill ; 0 said they dont live in Herne Hill
SE24 9AQ	2/0	2 said they live in Herne Hill ; 0 said they dont live in Herne Hill
SE24 9BA	1/0	1 said they dont live in Herne Hill ; 0 said they live in Herne Hill
SE24 9BH	1/0	1 said they live in Herne Hill ; 0 said they dont live in Herne Hill
SE24 9BJ	4/0	4 said they live in Herne Hill ; 0 said they dont live in Herne Hill
SE24 9BL	2/0	2 said they live in Herne Hill ; 0 said they dont live in Herne Hill

postCode	Responses	explanation
SE24 9BQ	1/0	1 said they live in Herne Hill ; 0 said they dont live in Herne Hill
SE24 9DA	1/0	1 said they live in Herne Hill ; 0 said they dont live in Herne Hill
SE24 9DB	1/0	1 said they live in Herne Hill ; 0 said they dont live in Herne Hill
SE24 9DH	3/0	3 said they live in Herne Hill ; 0 said they dont live in Herne Hill
SE24 9DL	2/0	2 said they live in Herne Hill ; 0 said they dont live in Herne Hill
SE24 9HA	3/0	3 said they live in Herne Hill ; 0 said they dont live in Herne Hill
SE24 9HB	15(1)/1	15 said they dont live in Herne Hill of who 1 said they also live somewhere else ; 1 said they live in Herne Hill
SE24 9HD	11(2)/2	11 said they dont live in Herne Hill of who 2 said they also live somewhere else ; 2 said they live in Herne Hill
SE24 9HE	18(3)/6	18 said they dont live in Herne Hill of who 3 said they also live somewhere else ; 6 said they live in Herne Hill
SE24 9HL	3/0	3 said they live in Herne Hill ; 0 said they dont live in Herne Hill
SE24 9HN	2/0	2 said they live in Herne Hill ; 0 said they dont live in Herne Hill
SE24 9HQ	1/0	1 said they live in Herne Hill ; 0 said they dont live in Herne Hill
SE24 9JA	2/0	2 said they live in Herne Hill ; 0 said they dont live in Herne Hill
SE24 9JE	1/0	1 said they live in Herne Hill ; 0 said they dont live in Herne Hill
SE24 9JG	2/0	2 said they live in Herne Hill ; 0 said they dont live in Herne Hill
SE24 9JL	1/0	1 said they dont live in Herne Hill ; 0 said they live in Herne Hill
SE24 9JU	2/0	2 said they live in Herne Hill ; 0 said they dont live in Herne Hill
SE24 9LB	1/0	1 said they live in Herne Hill ; 0 said they dont live in Herne Hill
SE24 9LE	1/0	1 said they live in Herne Hill ; 0 said they dont live in Herne Hill
SE24 9LS	1/0	1 said they live in Herne Hill ; 0 said they dont live in Herne Hill
SE24 9LT	2/0	2 said they live in Herne Hill ; 0 said they dont live in Herne Hill
SE24 9LZ	1/0	1 said they live in Herne Hill ; 0 said they dont live in Herne Hill
SE24 9ND	1/0	1 said they live in Herne Hill ; 0 said they dont live in Herne Hill
SE24 9NE	3/0	3 said they live in Herne Hill ; 0 said they dont live in Herne Hill
SE24 9NN	2/0	2 said they live in Herne Hill ; 0 said they dont live in Herne Hill
SE24 9NR	1/0	1 said they live in Herne Hill ; 0 said they dont live in Herne Hill
SE24 9NT	1/0	1 said they live in Herne Hill ; 0 said they dont live in Herne Hill
SE24 9NZ	1/0	1 said they live in Herne Hill ; 0 said they dont live in Herne Hill
SE24 9PA	3/0	3 said they live in Herne Hill ; 0 said they dont live in Herne Hill
SE24 9PN	1/0	1 said they live in Herne Hill ; 0 said they dont live in Herne Hill
SE24 9PP	1/0	1 said they live in Herne Hill ; 0 said they dont live in Herne Hill
SE24 9PS	1/0	1 said they dont live in Herne Hill; 0 said they live in Herne Hill

postCode	Responses	explanation
SE24 9PT	3/1	3 said they live in Herne Hill ; 1 said they dont live in Herne Hill
SE24 9PU	3/2	3 said they live in Herne Hill ; 2 said they dont live in Herne Hill
SE24 9PX	6/2	6 said they live in Herne Hill ; 2 said they dont live in Herne Hill
SE24 9PY	1/0	1 said they live in Herne Hill ; 0 said they dont live in Herne Hill
SE24 9QN	1/0	1 said they live in Herne Hill ; 0 said they dont live in Herne Hill
SE24 9QR	1/0	1 said they live in Herne Hill ; 0 said they dont live in Herne Hill
SE24 9QY	4/0	4 said they live in Herne Hill ; 0 said they dont live in Herne Hill
SE24 9SX	1/0	1 said they live in Herne Hill ; 0 said they dont live in Herne Hill
SE24 OAB	1/0	1 said they live in Herne Hill ; 0 said they dont live in Herne Hill
SE5 8BA	1/0	1 said they dont live in Herne Hill ; 0 said they live in Herne Hill
SE5 8DJ	1/0	1 said they dont live in Herne Hill ; 0 said they live in Herne Hill
SE5 8DX	2/1	2 said they dont live in Herne Hill ; 1 said they live in Herne Hill
SE5 8EB	5(1)/1	5 said they dont live in Herne Hill of who 1 said they also live somewhere else ; 1 said they live in Herne Hill
SE5 8EE	5/0	5 said they dont live in Herne Hill ; 0 said they live in Herne Hill
SE5 8EG	4(1)/0	4 said they live in Herne Hill of who 1 said they also live somewhere else ; 0 said they dont live in Herne Hill
SE5 8EP	6/0	6 said they dont live in Herne Hill ; 0 said they live in Herne Hill
SE5 8EQ	3(2)/0	3 said they live in Herne Hill of who 2 said they also live somewhere else ; 0 said they dont live in Herne Hill
SE5 8ER	6/0	6 said they dont live in Herne Hill ; 0 said they live in Herne Hill
SE5 8ET	1/0	1 said they dont live in Herne Hill ; 0 said they live in Herne Hill
SE5 8EU	1/0	1 said they dont live in Herne Hill ; 0 said they live in Herne Hill
SE5 8EX	4/0	4 said they dont live in Herne Hill ; 0 said they live in Herne Hill
SE5 8HL	4/2	4 said they dont live in Herne Hill ; 2 said they live in Herne Hill
SE5 8HN	8/0	8 said they dont live in Herne Hill ; 0 said they live in Herne Hill
SE5 8HR	2/1	2 said they dont live in Herne Hill ; 1 said they live in Herne Hill
SE5 8HS	1/0	1 said they live in Herne Hill ; 0 said they dont live in Herne Hill
SE5 8HT	5/0	5 said they dont live in Herne Hill ; 0 said they live in Herne Hill
SE5 8HW	6/0	6 said they dont live in Herne Hill ; 0 said they live in Herne Hill
SE5 8RH	1/0	1 said they dont live in Herne Hill ; 0 said they live in Herne Hill
SE5 8SP	1/0	1 said they dont live in Herne Hill ; 0 said they live in Herne Hill
SE5 8TL	1/0	1 said they dont live in Herne Hill ; 0 said they live in Herne Hill
SE5 9AN	2/1	2 said they live in Herne Hill ; 1 said they dont live in Herne Hill
SE5 9AP	2/0	2 said they live in Herne Hill ; 0 said they dont live in Herne Hill

postCode	Responses	explanation
SE5 9AR	1/0	1 said they dont live in Herne Hill ; 0 said they live in Herne Hill
SE5 9AU	2/0	2 said they dont live in Herne Hill ; 0 said they live in Herne Hill
SE5 9AW	2/1	2 said they live in Herne Hill ; 1 said they dont live in Herne Hill
SE5 9AX	4/2	4 said they dont live in Herne Hill ; 2 said they live in Herne Hill
SE5 9DH	1/0	1 said they dont live in Herne Hill ; 0 said they live in Herne Hill
SW2 1AW	1/0	1 said they dont live in Herne Hill ; 0 said they live in Herne Hill
SW2 2EU	1/0	1 said they dont live in Herne Hill ; 0 said they live in Herne Hill
SW2 2LB	1/0	1 said they live in Herne Hill ; 0 said they dont live in Herne Hill
SW2 2NG	1/0	1 said they dont live in Herne Hill ; 0 said they live in Herne Hill
SW2 2QP	8/0	8 said they live in Herne Hill ; 0 said they dont live in Herne Hill
SW2 2QR	1/0	1 said they live in Herne Hill ; 0 said they dont live in Herne Hill
SW2 2QS	1/0	1 said they live in Herne Hill ; 0 said they dont live in Herne Hill
SW2 3BD	1/0	1 said they dont live in Herne Hill ; 0 said they live in Herne Hill
SW2 3DL	1/0	1 said they dont live in Herne Hill ; 0 said they live in Herne Hill
SW2 3NX	1/0	1 said they dont live in Herne Hill ; 0 said they live in Herne Hill
SW9 7EQ	1/0	1 said they dont live in Herne Hill ; 0 said they live in Herne Hill

Question 2 (only posed from Lowden Rd. NE towards Loughborough Junction and from Herne Hill Road both NW and SE of Ruskin Park)

postCode	asset
SE24 0JB	Brockwell Park
SE24 0BT	Park
SE24 0BT	Park
SE24 0BT	Ruskin Park
SE24 0BT	Library
SE24 0BQ	Transport
SE24 0BQ SE24 0BT	Park
SE24 0BT	No view
SE24 0BT	
SE24 0BQ	Space Park
SE24 0BQ SE24 0BH	Park
SE24 0BH	Park
SE24 0BH	Park
SE24 0AA	Park
SE24 0AB	Park
SE24 0AB	Park/Hospital
SE24 0AB	Park
SE5 8EE	Transport
SE5 8EE	Accessibilities
SE5 8EB	Location
SE5 8EB	Ruskin Park
SE5 8DX	Quiet
SE5 8DX	Quiet
SE24 0AU	Transport
SE24 0AX	Transport
SE24 0AY	Park
SE24 0AY	Market
SE24 0AY	Parks
SE24 0AY	Park
SE24 0AD	Park
SE24 0AD	Community
SE24 0AD	Library/Park
SE24 0AD	Amenities
SE24 0AD	Parks
SE5 9AX	Park
SE24 0AW	Nothing
SE24 0AW	Library
SE24 0AW	Diversity
SE24 0AP	Parks
SE24 0AP	Don't know
SE24 0AP	Library
SE24 0JB	Park
SE24 0JB	Train Station
SE24 0JB	Transport
SE24 0HX	Park

postCode SE24 0HX SE24 0HX SE24 0HX SE24 0BT SE24 0BJ SE24 0BJ SE24 0BJ SE24 0BJ SE24 0BJ SE24 0AA SE24 0AB SE24 0AA SE24 0AB SE5 8EE SE5 8EB SE5 8EB SE5 8EB SE24 0AN SE24 0AH SE24 0AH SE24 0AH SE24 0AH SE24 0AH SE24 0AH <t< th=""><th>asset Hospital Library Hospital Illegible Illegible Hospital Illegible Parks/Transport Hospital/Park Park Library Library Varks Library Transport Supermarket Park Ruskin Park Library School Surgery Library Park School Surgery Library Park School Park School Park Park Park</th></t<>	asset Hospital Library Hospital Illegible Illegible Hospital Illegible Parks/Transport Hospital/Park Park Library Library Varks Library Transport Supermarket Park Ruskin Park Library School Surgery Library Park School Surgery Library Park School Park School Park Park Park
SE24 0HS SE24 0HZ	Park Shops + mobility
SE24 0HZ SE24 0HZ	access Library Park(Ruskin+Brockwell);railway@H
SE24 0HR SE24 0HT SE24 0HT SE24 0HT	Station music LJ Stn Hospital Leisure
SE24 0HT SE24 0BP SE24 0BP SE24 0BL SE5 8EG SE5 8EG SE5 8EG SE5 8EQ SE5 8EQ SE5 8EQ SE5 8EQ	Facilities/Shopping Ruskin Park safety LJ Stn Park/library/hospital Library Camberwell Gn Green Space Clean Environment Park Ruskin Park Ruskin Park

Appendix 4

Herne Hill Neighbourhood census profile and the HHF Committee profile

The Herne Hill area under the proposed neighbourhood plan straddles the two boroughs of Lambeth and Southwark. Since census data is limited to super-output levels it has been necessary to approximate a population assessment to a set of output areas which best cover the area (area: Lambeth 014A, Lambeth 014B, Lambeth 014E, Lambeth 018D, Lambeth 018E, Southwark 031B, Southwark 031C, Southwark 031D)

Using these approximate figures we can see that our Committee members represent a good reflection of our neighbourhood as regards a number of key census indicators. All figures are shown as a percentage of each section, e.g.

Census	Herne Hill Area 16,000 approx	HHF Committee 21 members (2017 data)
Gender		
A good mix of men and women	-	
Female	n/a	43
Male	n/a	57
Ages groups 2013 census (using ONS mid-yea The figures in () denote the percentage of adult through to 76. We actively engage young peop active volunteers sit within the 18 to 30 age gro The Committee contains a larger % of retired p reflective of time available for voluntary work	ts. The age range of our ole in our activities and oup.	a significant group of our
0-15	20	
16-29	19 (23)	
30-44	30 (37)	19
45-64	22 (28)	43
65+	9 (12)	38
2011 census figures		
Ethnicity		
White	72	86
Asian/Asian British	5	
Black/African/Caribbean/Black British	15	15
Other/Mixed ethnic group	8	
Country of birth		
UK	73	62
Not UK	27	38
Religion		

Christian	48	52
Buddhist	1.1	
Hindu	1.5	
Jewish	0.6	
Muslim	3	
Sikh	0.2	
Other religion	0.2	
_	45	40
No religion or not stated Health	45	48
Health related issues are an important to the ne	ighbourhood on sever	al levels and it is good to a
breadth of health positions and experiences wit	-	al levels and it is good to a
Very good health	87	50
Fair health	9	45
Bad or very bad health	4	5
Health effect on activities		
Day to day activities limited a lot	4	10
Day to day activities limited a little	9	25
Day to day activities not limited	87	65
Day to day activities not initited	07	05
Employment		
Economically active	79	53
Economically inactive	21	47
Economically active		
An employee	72	18
Self employed	20	82
Unemployed	5	
Student	3	
Households The Committee members represent a good mix profile of the neighbourhood	of household types not	t hugely different to the
Household types		
Couple household with dependent children	21	25
Couple household without dependent children	24	50
Lone parent household	10	5
One person household	29	15
Other household Types	16	
Household language		
%Households with at least one person aged 16 or over with English as a main language	93	90
%Households where no people aged 16 or over have English as a main language	17	10

Household ownership			
Owned outright	23	35	
Owned with a mortgage	31	40	
Socially rented	23	20	
Private rented	23	5	

Name	Lives or Works in the Area
	Live
	Work
	Live
	Work
	Live

Herne Hill Forum Committee members and status of membership

21 members are listed above.

Appendix 4.1 lists member addresses and is made available to the relevant Planning Authorities for purposes of verifying membership details.

Appendix 4.1

Herne Hill Forum contact details

This information is provided for purposes of verifying Committee membership required by section 61F(5c) of the Town and Country Planning Act 1990 as applied to Neighbourhood Plans

All members listed below live in the Area with the exception of those listed as 'business' who work in the area

Name	Address	Post Code	Email address
		SE24 0EA	
		SE24 0JT	
		SE24 9NY	
		SE24 0EA	
		SE24 0ED	
		SE24 9LT	
		SE24 0NP	
		SE24 0BW	
		SE24 9HZ	
		SE24 0JT	
		SE24 0NS	
		SE24 0LB	
		SE24 9PA	
		SE24 0BN	
		SE24 9LH	
		SE5 8EG	
		SE24 9JG	
		SE24 0BE	
		SE24 9DH	
		SE24 0PS	
		SE24 0BX	

Appendix 4.2

e-mail correspondence with elected members across the 3 wards in the Area to verify Forum membership intentions with respect to Neighbourhood Planning

Subject:PLS RESPOND - Herne Hill Neighbourhood Plan Date:Mon, 3 Jul 2017 09:00:06 +0100

From:

To:Agdomar,Michelle Cllr <MAgdomar@lambeth.gov.uk>, abirley@lambeth.gov.uk, Cowell,Fred Cllr <fcowell@lambeth.gov.uk>, MDeckersDowber@lambeth.gov.uk, Jim Cllr Dickson <JDickson@lambeth.gov.uk>, Holborn,Jack Cllr <JHolborn@lambeth.gov.uk>, anne.kirby@southwark.gov.uk, Lyons, Jane <Jane.Lyons@southwark.gov.uk>, Mitchell, Michael <Michael.Mitchell@southwark.gov.uk> CC:Tricia Keracher-Summerfield

Dear Cllrs (Herne Hill, Thurlow Park, Village)

Although it is not a mandatory requirement, both Lambeth and Southwark have queried our application regarding absence of Councillor membership of the Herne Hill Forum for purposes of the Neighbourhood Plan. The below statement has been put together to clarify the current status of membership, with the help of ClIr Lyons and ClIr Cowell.

"Herne Hill Forum established a sub-committee entitled the Neighbourhood Planning Working Group on the basis that its sole function was to develop the Neighbourhood Plan for Herne Hill. Councillors from each of the three wards which make up the Herne Hill area were invited to join and individuals from within these three wards regularly participated and contributed to this Group. (Full records of attendance of councillors at these meetings can be made available through minutes of the Group).

Our understanding as councillors was that this was a suitable and satisfactory level of engagement for the Neighbourhood Plan and therefore becoming a member of the Herne Hill Forum for the purpose of Neighbourhood Planning was not necessary at this time."

I'd be grateful if you would respond indicating whether you agree to the above statement by Wed. this week - this is a deadline imposed by Southwark and Lambeth for us to amend the application with this information.

If you have any questions before answering please do not hesitate to contact me.

Regards

- Acting chair - Herne Hill Forum

Summary of e-mail responses:

Councillor	Ward	Response
Jim Dickson	Herne Hill (Lambeth)	"That's fine by me."
Michelle Agdomar	Herne Hill (Lambeth)	"Fine with me."
Jack Holborn	Herne Hill (Lambeth)	No response
Fred Cowell	Thurlow Park (Lambeth)	"I think that works."
Max Deckers- Dowber	Thurlow Park (Lambeth)	"This looks fine."
Anna Birley	Thurlow Park (Lambeth)	" this looks fine to me!"
Jane Lyons	Village (Southwark)	"Am happy with this wording."
Michael Mitchell	Village (Southwark)	"I am happy to agree with this statement."
Anne Kirby	Village (Southwark)	No response